Flood Resiliency and the Town of Greece's Participation in the Community Rating System



John Gauthier, PE, CFM
Town of Greece

Overview

- The National Flood Insurance Program, Flood Resiliency and
- The use of the Community Rating System (CRS) in improving Flood Resiliency.

Participation in the National Flood Insurance Program

- Participation is voluntary (non-participating communities may face various sanctions that include loss of Federal aid for insurable buildings in the floodplains and homeowners will not be able to obtain conventional mortgages).
- In New York State:
 - ✓ 1471
- In Monroe County:
 - ✓ 1 City
 - √ 10 Villages
 - √ 19 Towns

Recent Legislative Milestones

- Biggert–Waters Flood Insurance Reform Act of 2012 (BW12)

 (following Katrina, Rita, Lee, Irene, Sandy, and others (storms 2005-2011))
 - Elimination of subsidized flood insurance rates for non-actuarially-based properties
 - Mapping of future conditions
 - Mandated FEMA/USACE cooperation/coordination on Levees
- Homeowner Flood Insurance Affordability Act of 2014
 - Delay of and limit to premium increases called for under BW12

Flood Insurance Program Pros & Cons (standard, default program conditions)

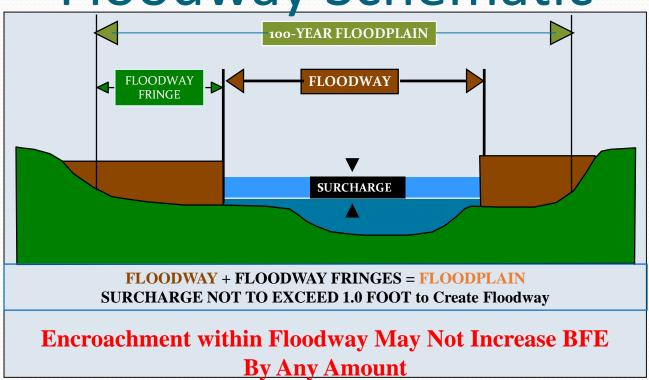
Pros

- Provides mechanism for sharing risk of Flooding across entire nation,
- Is established,
- Provides for economic stability for property owners and local governments.

Cons

- Encourages excessive
 risk-taking (more than a
 single stakeholder could
 pay for themselves),
- Generally allows filling of floodway buffer (AE outside floodway),
- Based on aging data and analysis.

Floodway Schematic




Local Floodplain Law Required

Prior Town of Greece Law

- Based on NYSDEC model from the 1990s
- Generally allows the filling of the Floodway Fringe
- Although the basic law is relatively lenient, it was enforced more forcefully than written through planning and engineering review

2018 Flood Damage Prevention Law

- Prohibits net Filling of Flood
 Plain
- Prohibits new buildings in the Floodplain
- Requires compliance with Building Code (2' freeboard)
- Regulates Floodplain beyond limits of FEMA Floodplain, based on prior studies and data from flood events




Gilbert White – "Floods are an act of God, but flood losses are largely an act of man"

The Community Rating System (CRS) in improving Flood Resiliency

Goals of the CRS

- Reduce flood damage,
- Strengthen and support the insurance aspects of the NFIP, and
- Encourage a comprehensive approach to floodplain management.



Community Responsibilities

- Designate a CRS Coordinator
- Cooperate with the ISO/CRS Specialist
- Implement CRS activities to degree desired
- Annual recertification & documentation
- Advise FEMA and ISO of program changes
- Maintain records, and FIRM maps forever

263

Program Benefits

- Reduced flood insurance rates
- Improved flood protection
- Enhanced public safety
- Improved Resiliency
- Technical assistance
- Incentive to continue proper care
 - Policy holders in communities that fail to maintain ratings are sent mailings informing them of communities' shortfalls.

CRS	Credit	*Premium Reduction		
Class	Points	IN SFHA	Outside SFHA	
1	4,500	45%	10%	
2	4,000	40%	10%	
3	3,500	35%	10%	
4	3,000	30%	10%	
5	2,500	25%	10%	
6	2,000	20%	10%	
7	1,500	15%	5%	
8	1,000	10%	5%	
9	500	5%	5%	
10	0	0%	0%	
		* Subject to several conditions		

Municipality	Class
Amherst, Town of	8
Ashland, Town of	9
Batavia, City of	7
Bayville, Village of	8
Big Flats, Town of	8
Canandaigua, City of	8
Chemung, Town of	9
Chenango, Town of	9
Corning, City of	9
East Fishkill, Town of	8
East Rockaway, Village of	9
Elmira, City of	8
Esperance, Town of	9
Fleischmanns, Village of	9
Freeport, Village of	7
Greece, Town of	6
Harrison, Town of	8
Horseheads, Town of	9
Horseheads, Village of	9
Johnson City, Village of	9
Long Beach, City of	7
Mamaroneck, Village of	8
Margaretville, Village of	8
Middletown, Town of	7
Moravia, Village of	8
Niagara Falls, City of	8
Scarsdale, Village of	8
Southport, Town of	8
Suffern, Village of	9
Syracuse, City of	7
Union, Town of	8
Walton, Town of	8
Walton, Village of	8
Wellsburg, Village of	9

CRS Scoring

List of Community Rating Service Activities

300 Series Public Information Activities

310 Elevation Certificates

320 Map Information Service Activity

330 Outreach Projects

340 Hazard Disclosure

350 Flood Protection Information

400 Series: Mapping and Regulations

360 Flood Protection Assistance Activity

410 Floodplain Mapping

420 Open Space

430 Higher Standards

440 Flood Data Maintenance Activity

450 Stormwater Management

500 Series: Flood Damage Reduction Activities

510 Floodplain Management Planning

520 Acquisition and Relocation Activity

530 Flood Protection Activity

540 Drainage System Maint

600 Series: Warning and Response

610 Flood Warning and Response Activity

620 Levees Activity

630 Dams Activity

Higher Regulatory Standards

	Activity	Code	Max Points	
a.	Development limitations	DL	1,330	
	DL1 Prohibition of Fill in FP		280	
	b Compensatory storage required for filling		140	
	DL3 Prohibition of outdoor storage		50	
b.	Freeboard	FRB	500	
c.	Foundation protection	FDN	80	
d.	Cumulative substantial improvements	CSI	90	
e.	Lower substantial improvements	LSI	20	
f.	Protection of critical facilities	PCF	80	
g.	Enclosure limitations	ENL	390	
h.	Building code	ВС	100	
i.	Local drainage protection	LDP	120	
j.	Manufacture home park regulations	MHP	15	
k.	Coastal A Zone regulations	CAZ	500	
L.	Special hazards regulations	SHR	100	
m.	Tsunami	TSR	50	
n.	Coastal erosion hazard regulations	CER	370	
0.	Other higher standards	OHS	100	
p.	State mandated standards	SMS	20	
q.	Staff training	RA	67	

CRS and Floodplain Information

WWW.CRSresources.org

WWW.NYFLoods.org